Basin Conditions
Update

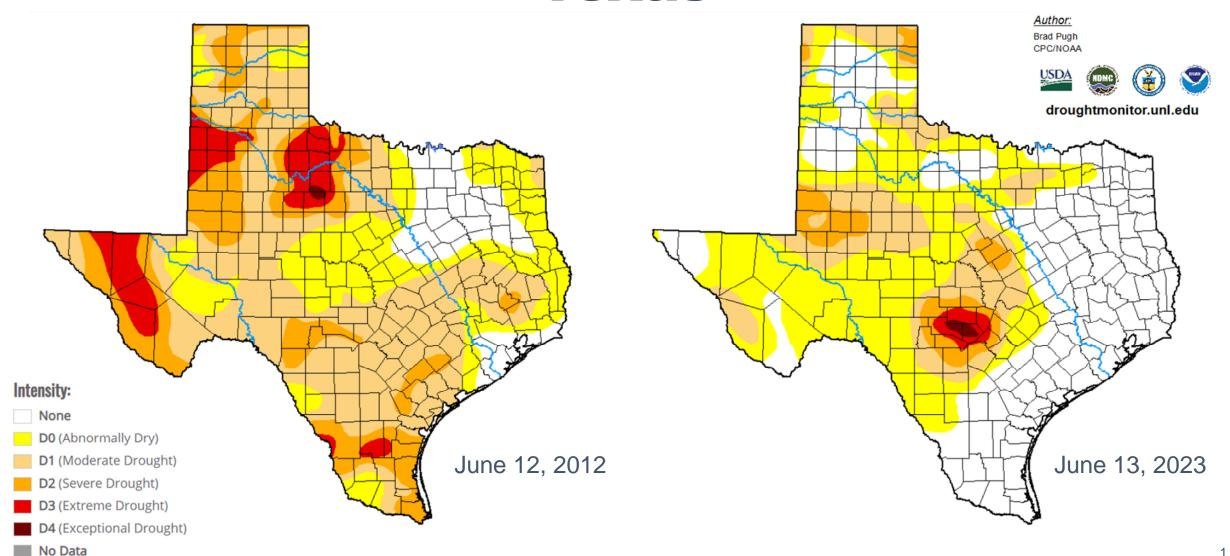
Planning and Public Policy Committee Meeting June 21, 2023





U.S. Drought Monitor **Texas**

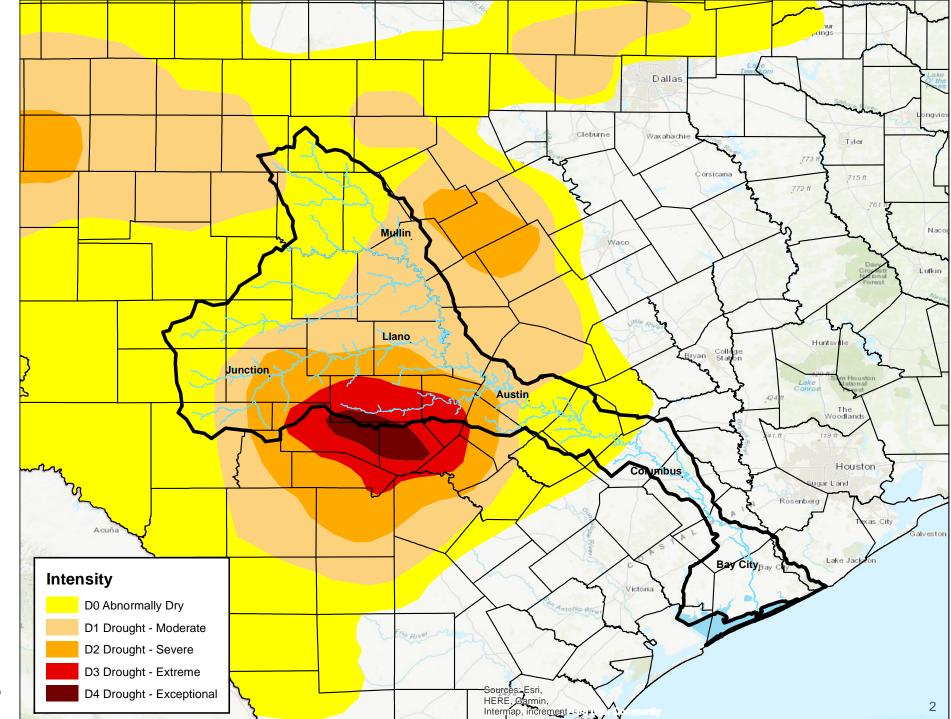
The Drought Monitor focuses on broad-scale conditions. Local conditions may vary. For more information on the Drought Monitor, go to https://droughtmonitor.unl.edu/About.aspx



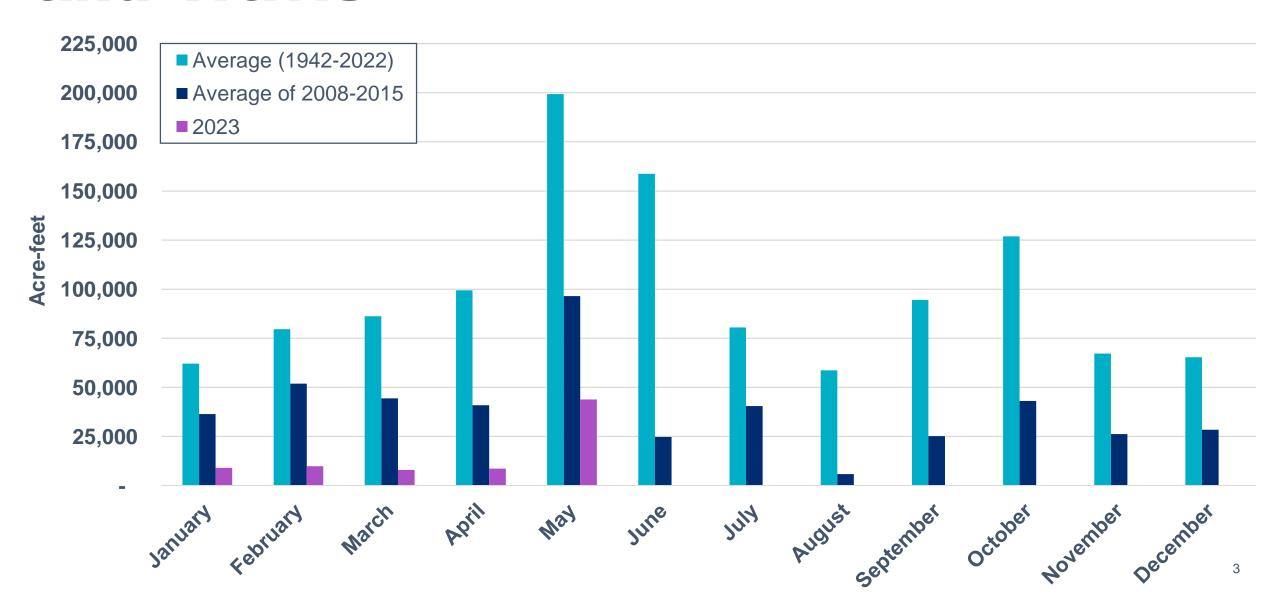
U.S. Drought Monitor

Lower Colorado River Basin

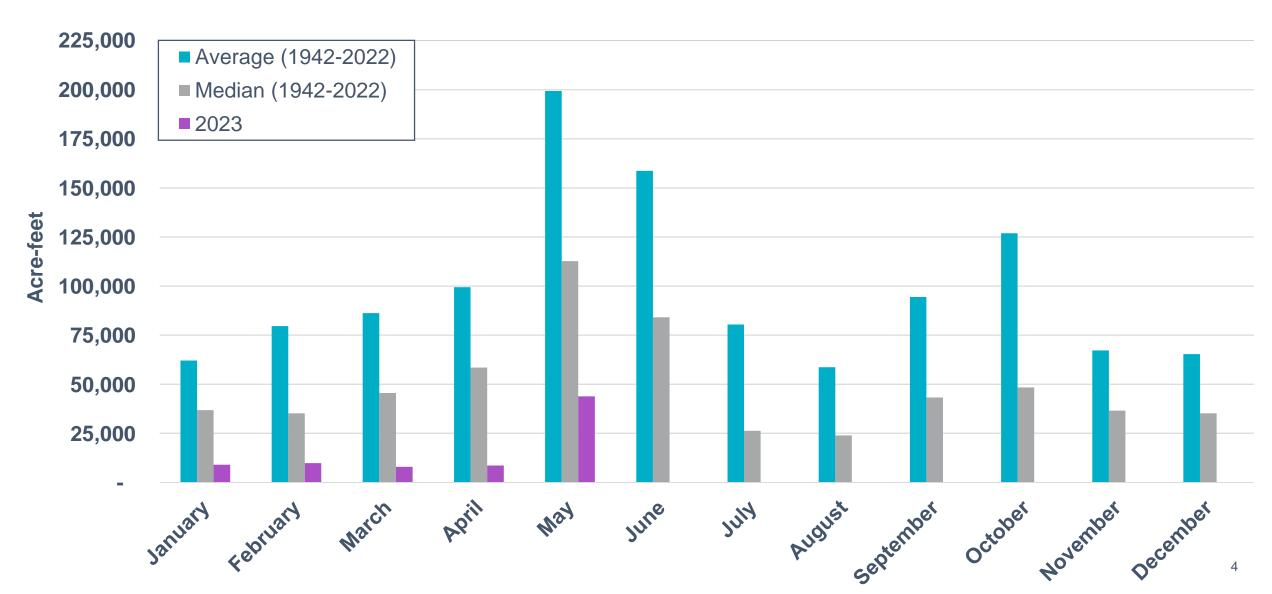
As of June 13, 2023



Water Flowing Into Lakes Buchanan and Travis

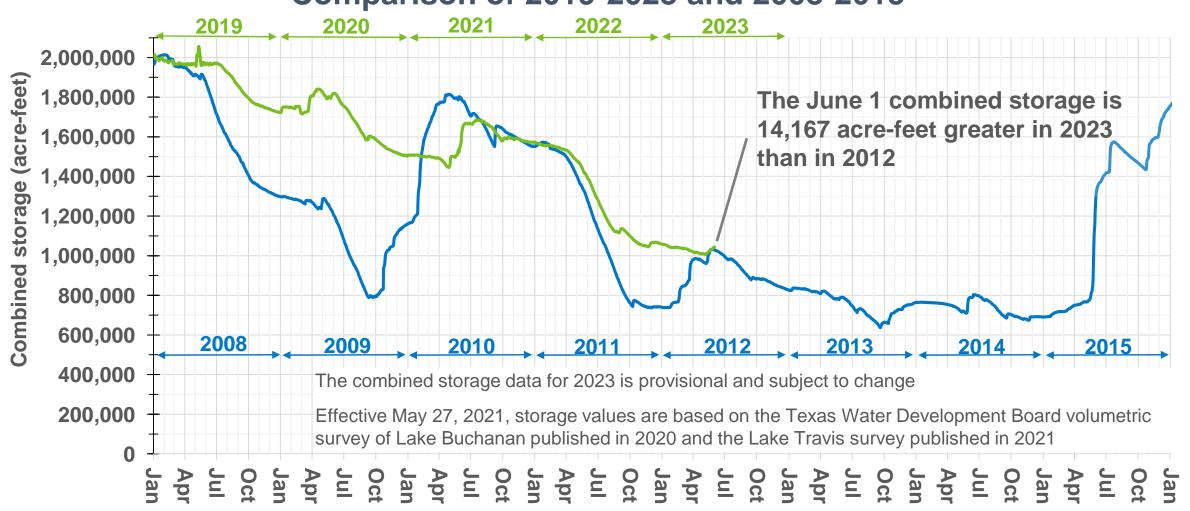


Water Flowing Into Lakes Buchanan and Travis – Median

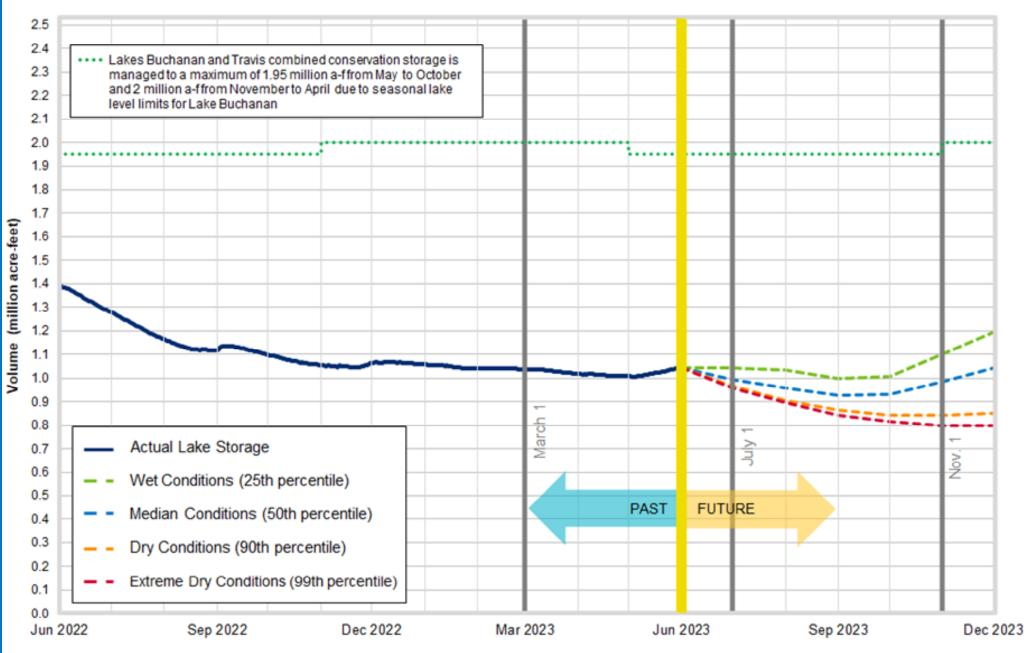


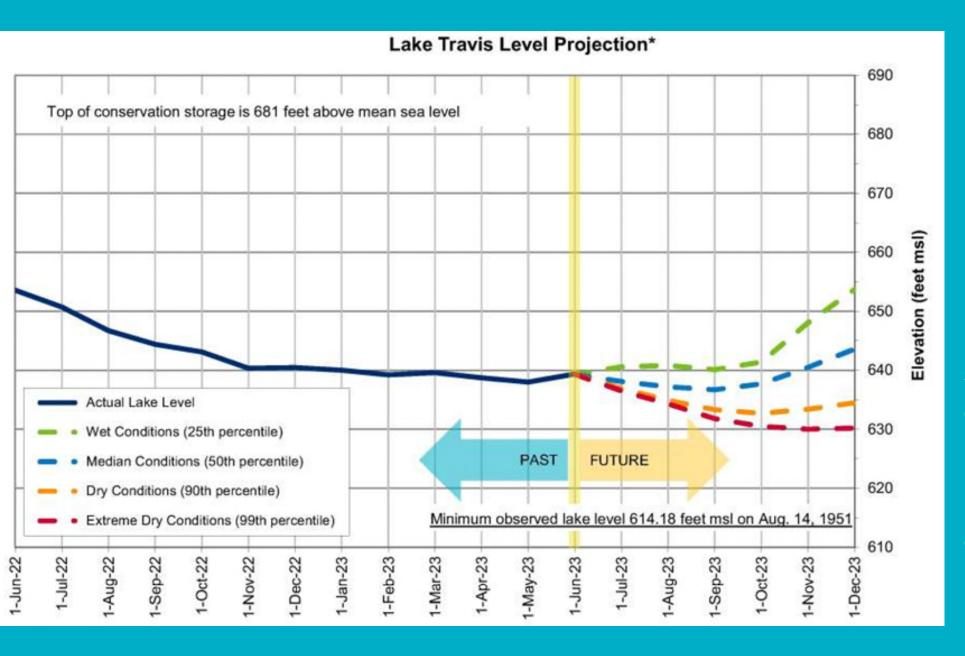
Combined Storage of Lakes Buchanan and Travis

Comparison of 2019-2023 and 2008-2015



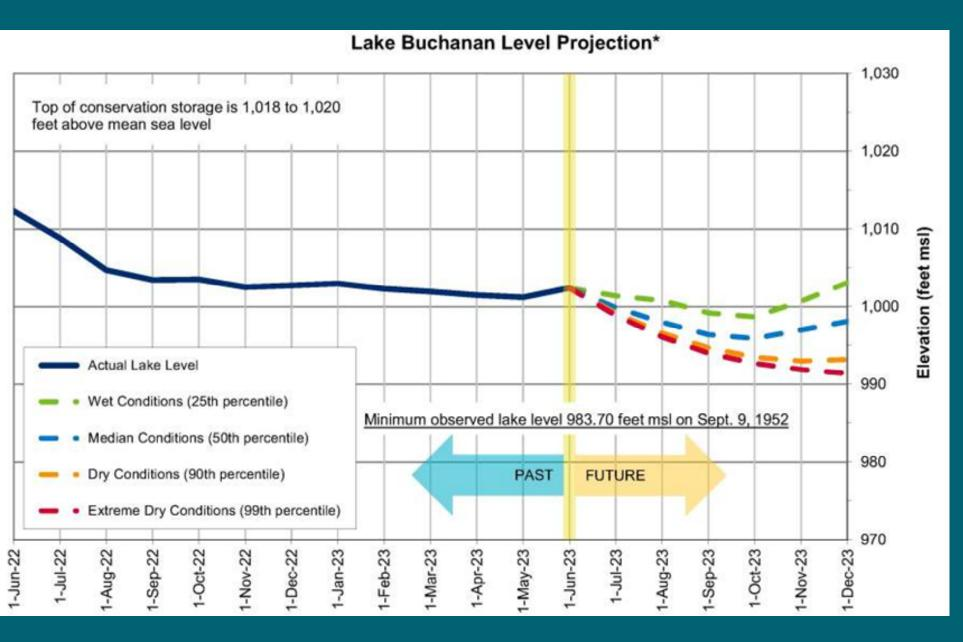
Lakes Buchanan and Travis Total Combined Storage Projections





Average for June: 669.60 feet msl

Historic low (1951): 614.18 feet msl



Average for June: 1,013.65 feet msl

Historic low (1952): 983.70 feet msl

Lake Level Comparisons



^{*}For purposes of the 2020 Water Management Plan, the combined storage is defined as the total of the daily average volume of water in lakes Buchanan and Travis. This determination excludes any water in Lake Buchanan above elevation 1,018 feet msl in the months of May through October or above 1,020 feet msl in the months of November through April and any water in Lake Travis above elevation 681 feet msl.

