Basin Conditions
Update

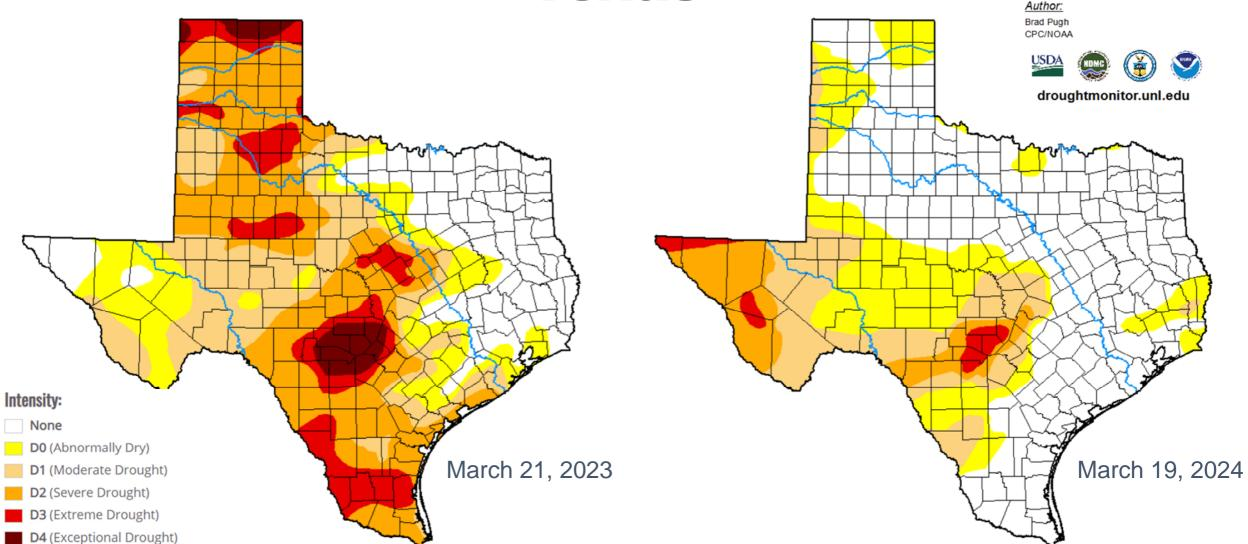
LCRA Board of Directors Meeting March 26, 2024





#### U.S. Drought Monitor Texas

The Drought Monitor focuses on broad-scale conditions. Local conditions may vary. For more information on the Drought Monitor, go to https://droughtmonitor.unl.edu/About.aspx

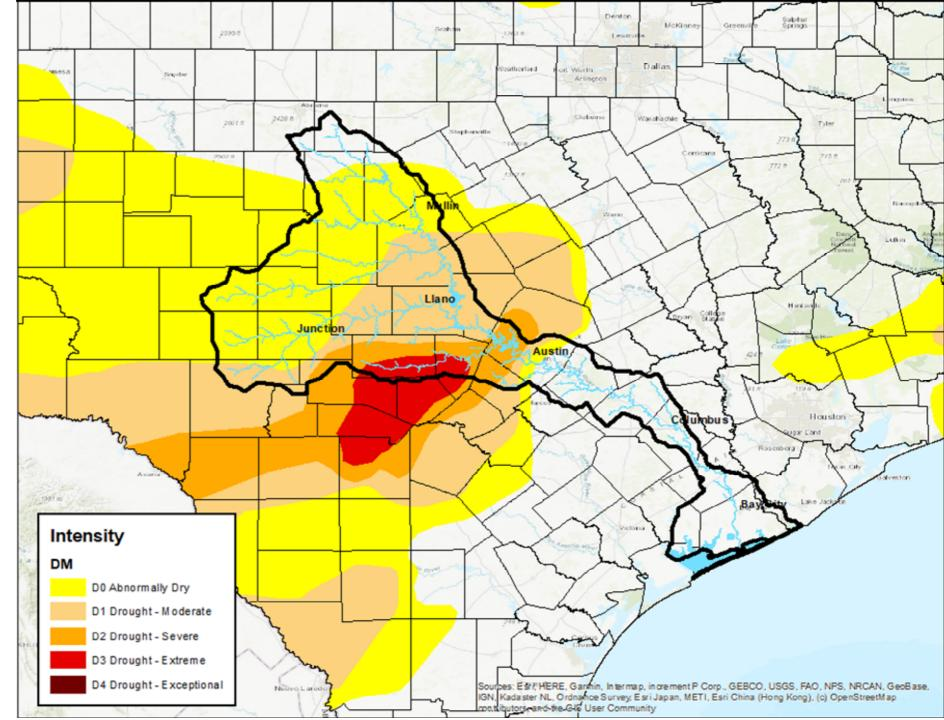


No Data

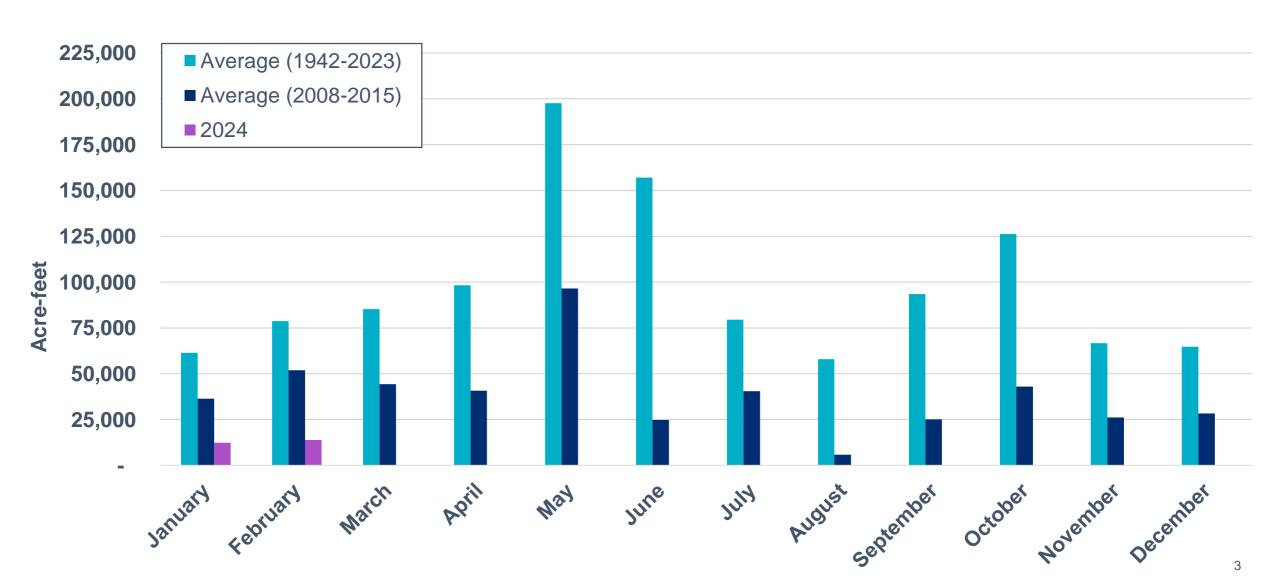
# U.S. Drought Monitor

#### Lower Colorado River Basin

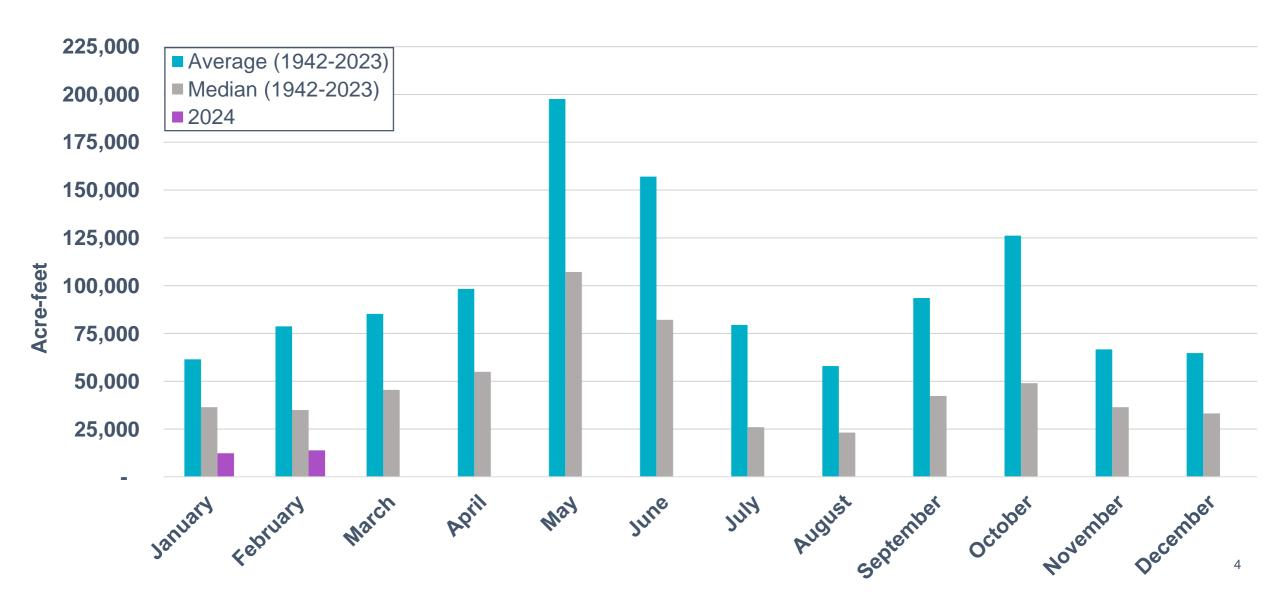
As of March 19, 2024



## Water Flowing Into Lakes Buchanan and Travis

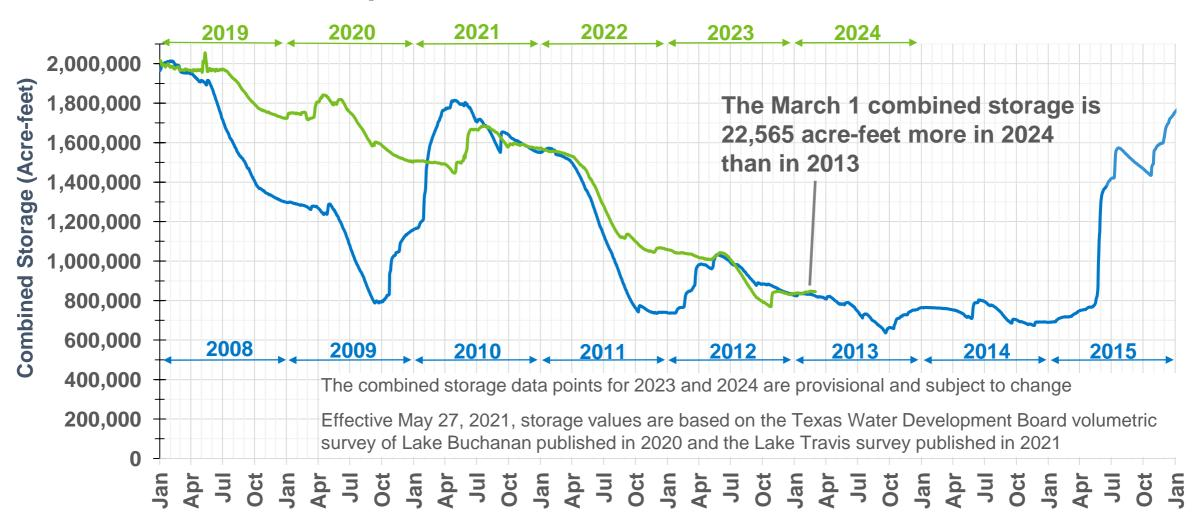


## Water Flowing Into Lakes Buchanan and Travis – Median

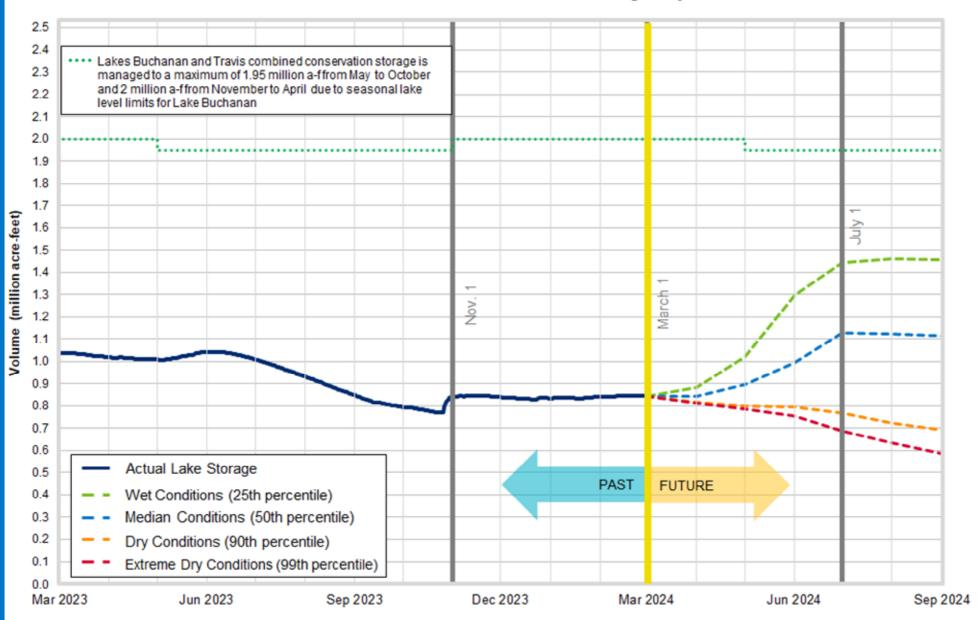


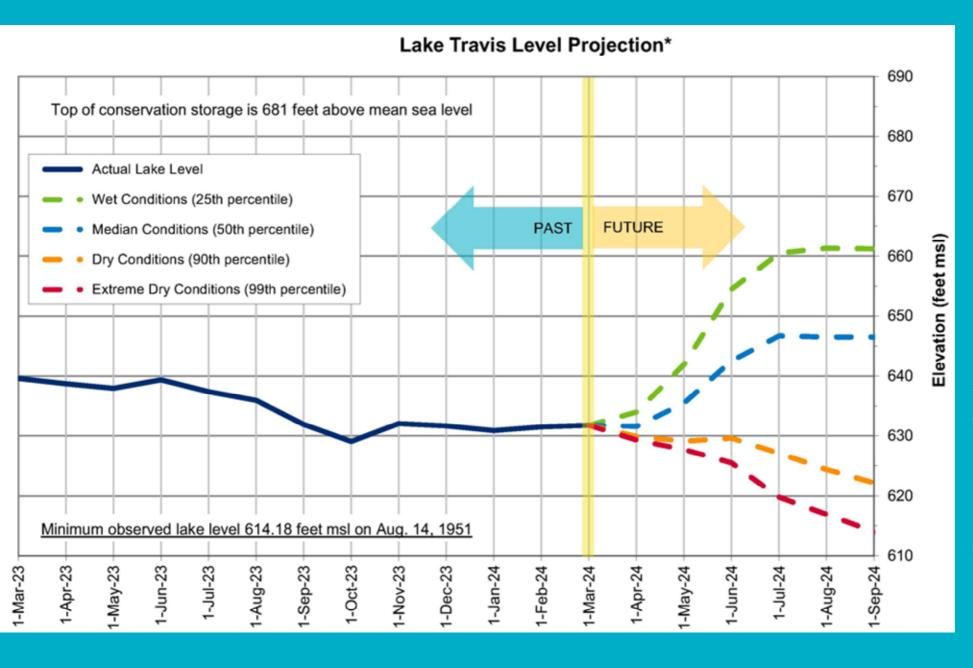
### Combined Storage of Lakes Buchanan and Travis

Comparison of 2019-2024 and 2008-2015



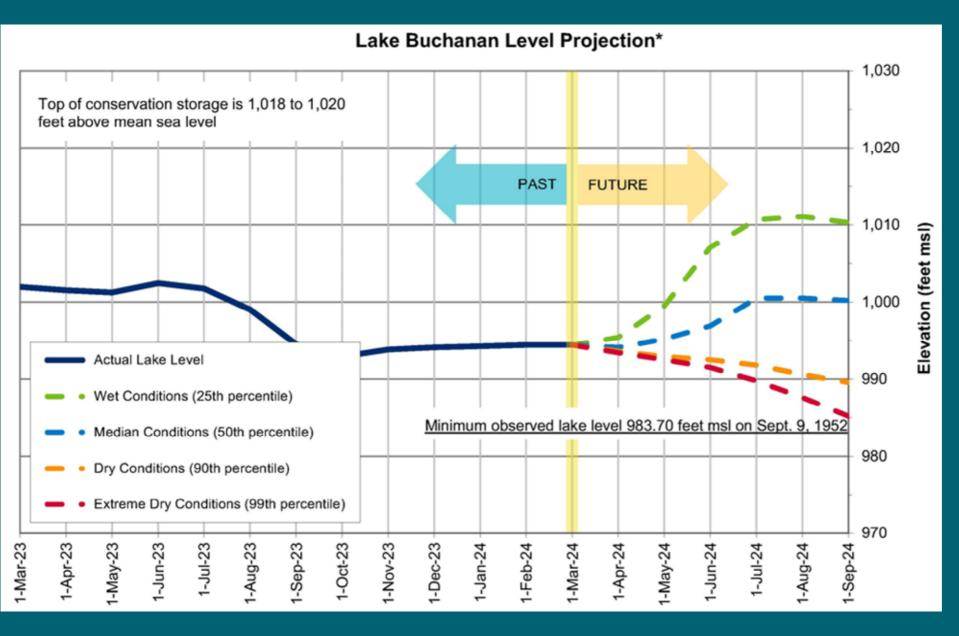
#### Lakes Buchanan and Travis Total Combined Storage Projections





Average for March: 668.74 feet msl

Historic low (1951): 614.18 feet msl



Average for March: 1,011.51 feet msl

Historic low (1952): 983.70 feet msl





\*For purposes of the 2020 Water Management Plan, the combined storage is defined as the total of the daily average volume of water in lakes Buchanan and Travis. This determination excludes any water in Lake Buchanan above elevation 1,018 feet msl in the months of May through October or above 1,020 feet msl in the months of November through April and any water in Lake Travis above elevation 681 feet msl.

